



Professional Master's Degree Drone Piloting

» Modality: online

» Duration: 12 months

» Certificate: TECH Technological University

» Dedication: 16h/week

» Schedule: at your own pace

» Exams: online

We b site: www.techtitute.com/pk/engineering/professional-master-degree/master-drone-piloting

Index

01		02			
Introduction		Objectives			
	p. 4		p. 8		
03		04		05	
Skills		Course Management		Structure and Content	
	p. 14		p. 18		p. 22
		06		07	
		Methodology		Certificate	

p. 34

p. 42





tech 06 | Introduction

Drones are at the service of sectors such as agriculture, industry, audiovisual or construction, where they allow for more precise inspection, control, surveillance, monitoring or imaging with a completely different perspective for human beings. Although piloting them may seem simple given their size, it requires knowledge of aeronautics, as well as of the legal regulations in force to avoid infringements incurred in through misuse.

The increase in the number of drones and their functionalities has led companies around the world not only to invest in the manufacture and design of drones, but also to demand qualified personnel to fly them. This is an excellent opportunity for engineering professionals to advance in this emerging technological field. This Professional Master's Degree precisely provides an advanced body of knowledge on drone piloting, as well as the use of this technology in goods transportation, rescue missions or aerial photography.

Likewise, over the course of this 12-month program, professionals will acquire knowledge of both operational and safety aspects. They will also delve into the ways to facilitate legal regulation compliance, the study and analysis of meteorology that provides specific knowledge of flight safety or unmanned aerial platform operations and procedures. All this will be provided by means of innovative multimedia content complemented by practical case simulations, which will shape a much more direct and clear vision of drone piloting.

A flexible Professional Master's Degree taught exclusively online, giving professionals the opportunity to access a higher education program at the forefront of academia. It only requires a computer or tablet with an Internet connection to access the virtual campus where the syllabus and content is hosted. With no classroom attendance or fixed schedules, students are presented with a program that gives them the option of taking it at their convenience.

This **Professional Master's Degree in Drone Piloting** contains the most complete and up-todate program on the market. The most important features include:

- Practical cases presented by experts in drone piloting
- The graphic, schematic, and practical contents with which they are created, provide scientific and practical information on the disciplines that are essential for professional practice
- Practical exercises where self-assessment can be used to improve learning
- Its special emphasis on innovative methodologies
- Theoretical lessons, questions to the expert, debate forums on controversial topics, and individual reflection assignments
- Content that is accessible from any fixed or portable device with an Internet connection



A Professional Master's Degree where you will learn how to transport goods using drones. Enroll now"

Introduction | 07 tech



The advanced syllabus, which includes optimal weather conditions to fly drones, will be available to you 24 hours a day"

The program's teaching staff includes professionals in the sector who contribute their work experience to this educational program, as well as renowned specialists from leading societies and prestigious universities.

The multimedia content, developed with the latest educational technology, will provide students with situated and contextual learning, i.e., a simulated environment that will provide immersive education programmed to learn in real situations.

This program is designed around Problem-Based Learning, whereby students must try to solve the different professional practice situations that arise during the academic year. To that end, they will be assisted by an innovative, interactive video system created by renowned experts.

This program delves into the most relevant human factors that influence teamwork in remotely piloted aircraft.

A 100% online training that will allow you to balance your studies with the rest of your daily activities.







tech 8 | Objectives



General objectives

- Carry out the test flights necessary for the development of air operations following the manufacturer's maintenance manual indications and the legislation in force
- Identify the work procedures involved in each intervention, both flight and maintenance, in order to select the required technical documentation
- Assess situations of occupational risk prevention and environmental protection, proposing and applying preventive and protective measures, personal and collective, according to the applicable regulations in work processes, to ensure safe environments





Specific objectives

Module 1. Navigation and Interpretation of Maps

- Interpret the different projections of the earth to apply them to different aircraft positions
- Navigate the aircraft safely by hand, knowing the position of the aircraft at all times
- Navigate the aircraft automatically and safely, knowing its position at all times and being able to intervene in any phase of the flight
- Gain in-depth knowledge of the different navigation aids, their sources and applications
- Learn to implement navigation aids
- Develop the ability to take into account the limitations that each legislation publishes to carry out flights in safe conditions

Module 2. Meteorology

- Develop the capabilities, skills and aptitude in this discipline
- Differentiate the quality of the sources when gathering aeronautical meteorology information
- Interpret the different meteorological products to be used in scheduled flights
- Apply the knowledge acquired in each phase of the flight
- Prevent potential adversities to which the flight may be subjected

Module 3. Human Factors for Remotely Piloted Aircraft

- Acquire an integrated vision of aviation psychology and medicine
- Gain in-depth knowledge of the situational causes and consequences related to professional remote piloting
- Adapt to new work situations generated as a result of the means and aeronautical techniques used, labor relations and other aspects related to the specialization
- Maintain fluid relations with the members of the functional group in which they are integrated, taking responsibility for the achievement of the objectives assigned to the group, respecting the work of others, organizing and directing collective tasks and cooperating in overcoming the difficulties that arise
- Solve problems and make decisions within the scope of their subordinates' and their own achievements, within the framework of established rules and plans

Module 4. Operational Procedures

- Establish procedures as a fundamental basis for flight and air operations
- Develop a critical capacity and prioritize flight safety and the review of procedures in accordance with the company's internal legal formalities and external aviation regulations
- Acquire an overview of the operations manual and turn it into a specific procedure guide Observe it and communicate any possible improvements through regulatory channels
- Identify and respect the different operational scenarios in which the aerial activity will be carried out
- Understand the responsibility of flight personnel: As pilots and observers
- Understand how to become an operator
- Be sensitized to record flight times and aircraft maintenance
- Inform pilots of the maintenance of their competence and skills
- Specialize in operating procedures and qualifications

tech 12 | Objectives

Module 5. Communication

- Define and know the characteristics of waves and their transmission
- Identify frequency bands and know their main characteristics
- Aeronautical frequency bands
- Identify and know the types of wave: Radio waves Ground waves Celestial waves
- Know and identify the main components in radio transmission and the elements involved
- Identify the different categories of the messages
- Learn to use the phonetic alphabet: Transmission of letters and numbers

 Decimal numbers Identifiers
- Use the structure and components of standard communications: Communication structure Message order Listening
- Correct application of transmission techniques Microphone techniques Message transmissions Message collation
- Describe and use standard phraseology: Messages and use in air traffic and general air travel
- Gain in-depth knowledge of the different types of aerodromes and the types of transmission used in each of them: controlled and uncontrolled aerodromes: Controlled and uncontrolled aerodromes
- Comprehend and implement emergency procedures: Description and practice of the procedures Danger conditions Content of distress messages Radio silence Powers of the competent authority
- Prioritize and implement emergency procedures

Module 6. Dangerous Goods and Aviation

- Develop a critical capacity in accordance with the legal procedures to comply with legislation
- Establish the appropriate procedures for this type of goods, as a fundamental basis for the specialized transportation requirements
- Identify potential anomalies, intentional or unintentional, and take action to protect the integrity of people and property
- Provide technological procedures in order to optimize the processes necessary dangerous goods transportation

Module 7. Engineering Technology in Flight

- Acquire an overview of the design of a drone based on a concrete example
- Acquire sufficient skills to perform safe flights, integrating all phases of flight and demonstrating the relevance of design and technology
- Acknowledge the importance of adequate flight preparation to ensure safe flights
- Acquire responsible habits regarding the basic and mandatory maintenance of aerial platforms
- Register the flights in the corresponding books



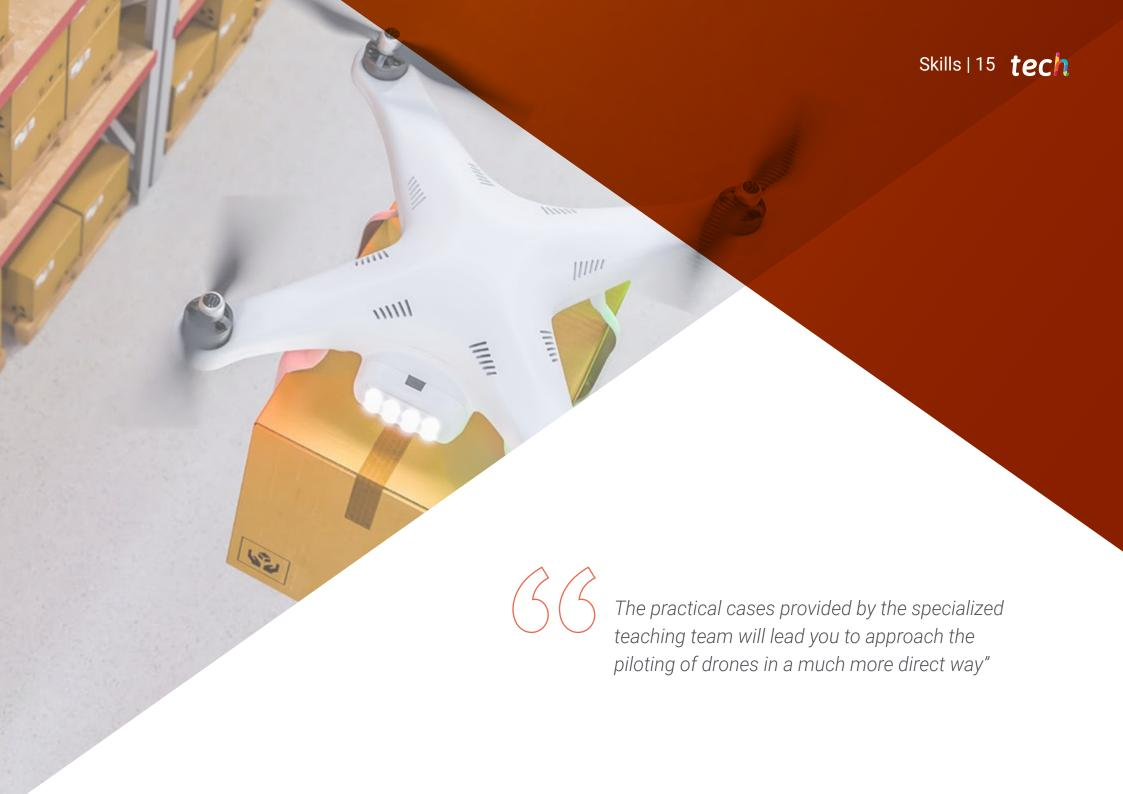
Module 8. Integration of Drones for Industry and Practical Uses

- Implement specific procedures in aerial filming
- Design and organize, for later use, the most specific modes of action to obtain the desired end product: images in the air and on the ground, both indoors and outdoors
- Perform a variety of tasks applied to technical and scientific work: filming, risk assessment, inspections, surveillance and security, and search and rescue using advanced engineering techniques
- Manage the images generated in the various scenarios in a complete and specific way
- Prepare formats for different purposes: conversion, delivery to the final customer, social networks



A program designed to provide you with the latest advances in drone navigation for safety and inspection purposes"





tech 16 | Skills



General skills

- Master the global environment of drone flights, from international contexts and markets, to project development, operation and maintenance plans and sectors such as insurance and asset management
- Apply acquired knowledge and problem-solving skills in current or unfamiliar environments within broader contexts related to drone flights
- Integrate knowledge and gain a deeper vision of the different uses of drones, as well as the importance of their use in today's world
- Know how to communicate design, development and management concepts of the different drone flight systems
- Understand and internalize the scope of digital and industrial transformation applied to drone flight systems for efficiency and competitiveness in today's market
- Critically analyze, evaluate and synthesize new and complex ideas related to the field of drone flights
- Learn to promote, in professional contexts, technological, social or cultural progress within a knowledge-based society





Specific skills

- Perform safe flights being familiar with normal and emergency aeronautical procedures, applying and respecting the legislation in force
- Implement aeronautical communication in the environment, complying with the specific aeronautical authority regulations
- Manage the flight trajectory safely, both automatically and manually, in compliance with the regulatory framework
- Analyze the different situations in various potential scenarios for safe decision-making
- Manage workloads effectively
- Select the technical documentation required according to the operation to be performed, complying with specific aeronautical regulations
- Adapt to the constant regulatory and technological changes, complying with specific aeronautical regulations
- Possess a high capacity for constant learning
- Perform actions related to the organization and management of mandatory basic maintenance
- Access and/or expand your professional environment in technical operations or aerial work



Improve your drone flight skills and advance your career with this qualification. Enroll now"





Management



Mr. Pliego Gallardo, Ángel Alberto

- Airline Transport Pilot (ATPL)
- RPAS, Ultralight Aircraft and Private Plane Pilot
- Instructor and Theoretical and Practical Examiner for RPAS
- Authorised Operator for AESA (State Aviation Safety Agency)
- Manufacturer of RPAS authorized by AESA
- University Professor, UNEATLANTICO
- University Diploma from the Secretary of State for Universities and Research
- Professor of "Aircraft Maintenance" European Social Fund Course (TMVV0004P0) FEMPA 2019
- Degree in Primary Education Teaching from the University of Alicante
- Pedagogical Aptitude Course from the University of Alicante



Mr. Bazán González, Gerardo

- Electrical Engineer
- * Specialist in Aviation Works in Spain and Latin America
- Key Account and Institutional Expert
- RPAS Pilot

Professors

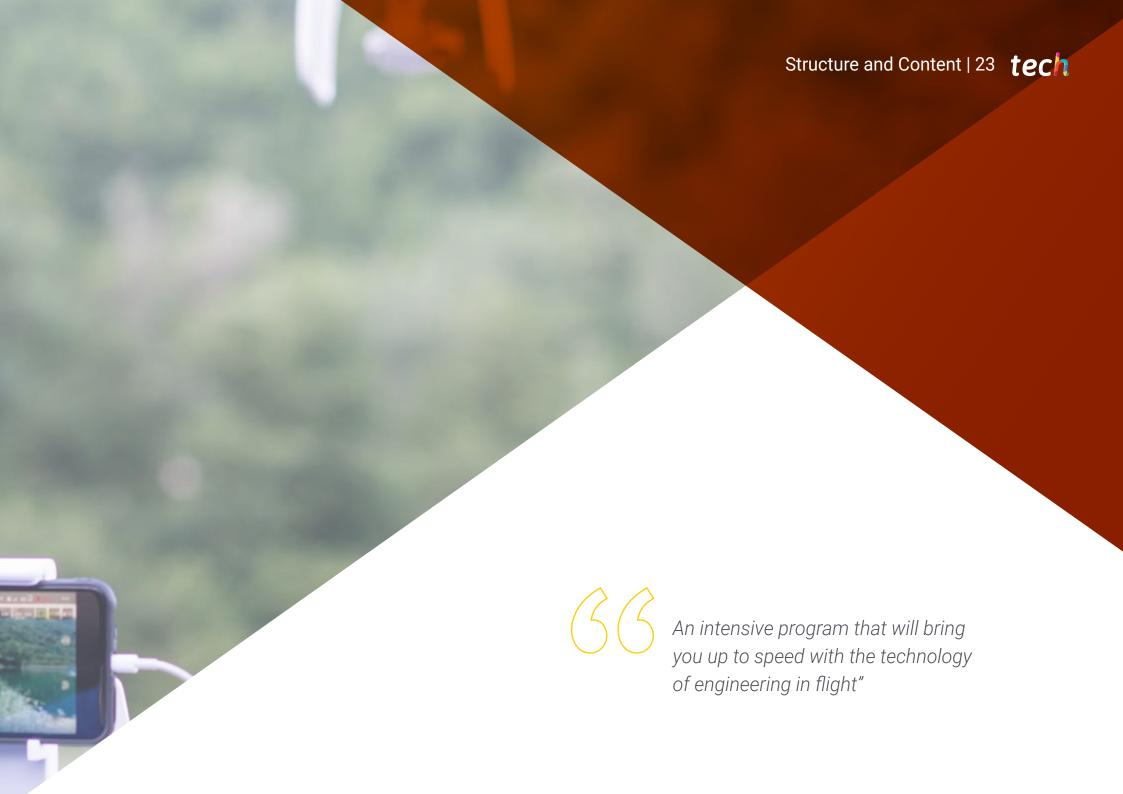
Ms. López Amedo, Ana María

- Specialist and Expert in Unmanned Aviation
- RPAS Pilot
- RPAS Instructor
- RPAS Examiner
- Vice president of the Federation for Air Sports in the Community of Valencia
- President of the San Vicente del Raspeig Air Sports Club
- Institutional Expert

Mr. Fernández Moure, Rafael L.

- Specialist in Airport Security
- Expert in Airport Security
- RPAS Pilot RPAS Instructor





tech 24 | Structure and Content

Module 1. Navigation and Interpretation of Maps

- 1.1. Fundamental Concepts
 - 1.1.1. Definitions
 - 1.1.2. Application
 - 1.1.3. Routometer
- 1.2. The Earth: Longitude, Latitude, Positioning
 - 1.2.1. Geographical Coordinates
 - 1.2.2. Positioning
- 1.4. Aeronautical Charts: Interpretation and Use
 - 1.4.1. Aeronautical Charts
 - 1.4.2. Typology of Aeronautical Charts
 - 1.4.3. Projections of Aeronautical Charts
- 1.5. Navigation: Types and Techniques
 - 1.5.1. Types of Flight
 - 1.5.2. Observed Navigation
 - 1.5.2.1. Dead Reckoning Navigation
- 1.6. Navigation: Aids and Equipment
 - 1.6.1. Navigation Aids
 - 1.6.2. Applications
 - 1.6.3. Equipment for Flights with RPAS
- 1.7. Limitations of Altitude and Distance. Use of Airspace
 - 1.7.1. VLOS
 - 1.7.2. BVLOS
 - 1.7.3. EVLOS
- 1.8. GNSS. Use and Limitations
 - 1.8.1. Description
 - 1.8.2. Operation
 - 1.8.3. Control and Accuracy. Limitations
- 19 GPS
 - 1.9.1. Fundamentals and Functions of GLONASS and GPS
 - 1.9.2. Differences between GLONASS and GPS
 - 1.9.3. GPS

- 1.10. AIP-ENAIRE Maps
 - 1.10.1. ENAIRE
 - 1.10.2. INSIGNIA. Online Aeronautical Information Maps
 - 1.10.3. INSIGNIA VFR. Online Aeronautical Information Maps for VFR Flights

Module 2. Meteorology

- 2.1. Abbreviations
 - 2.1.1. Definition
 - 2.1.2. Abbreviations Applied to Aviation
 - 2.1.3. Abbreviations and Definitions of the MET Services Guide
- 2.2. The Atmosphere
 - 2.2.1. Thesis. Layers of the Atmosphere
 - 2.2.2. Temperature, Density and Pressure
 - 2.2.3. Cyclone. Anticyclone
- 2.3. Altimetry
 - 2.3.1. Particularities and Fundamentals
 - 2.3.2. Calculations with Instruments
 - 2.3.3. Calculations without Instruments
- 2.4. Atmospheric Phenomena
 - 2.4.1. Wind
 - 2.4.2. Clouds
 - 2.4.3. Fronts
 - 2.4.4. Turbulence
 - 2.4.5. Wind Shear
- 2.5. Visibility
 - 2.5.1. Visibility on the Ground and in Flight
 - 2.5.2. VMC Conditions
 - 2.5.3. IMC Conditions
- 2.6. Meteorological Information
 - 2.6.1. Low Elevation Charts
 - 2.6.2. METAR
 - 2.6.3. TAF
 - 2.6.4. SPECI

Structure and Content | 25 tech

2.7.	Meteor	ological Previsions			
	2.7.1.	TREND			
	2.7.2.	SIGMET			
	2.7.3.	GAMET			
	2.7.4.	AIRMET			
2.8.	Solar S	Solar Storms			
	2.8.1.	Thesis			
	2.8.2.	Features			
	2.8.3.	Procedures for Obtaining Meteorological Information on Earth			
2.9.	Practic	Practical Procedures for Obtaining Meteorological Information			
	2.9.1.	Before the Flight			
	2.9.2.	During the Flight			
	2.9.3.	VOLMET			
Mod	lule 3. ⊦	Human Factors for Remotely Piloted Aircraft			
3.1.		utical Psychology			
0.1.	3.1.1.	Definition			
		Principles and Functions			
		Objectives			
3.2.		e Psychology			
		Definition			
	3.2.2.	FORTE Model			
		FLOW Model			
		PERMA Model			
		EXPANSION Model			
	3.2.6.	Potentialities			
3.3.	Medica	l Requirements			
	3.3.1.	Limitations in Europe			
	3.3.2.	Classification			
	3.3.3.	Periods of Validity of Aeronautical Medical Certificates			
3.4.	Concep	ots and Good Practice			
	3.4.1.	Objectives			
	342	Domains			

	3.4.3.	Regulations		
	3.4.4.	Considerations		
	3.4.5.	Procedures		
	3.4.6.	Drugs		
	3.4.7.	Vision		
	3.4.8.	Clinical Aspects		
3.5.	The Ser	ises		
	3.5.1.	The View		
	3.5.2.	Structure of the Human Eye		
	3.5.3.	Hearing: Definition and Outline		
3.6.	Situatio	nal Conscience		
	3.6.1.	The Effect of Disorientation		
	3.6.2.	The Illusion Effect		
	3.6.3.	Other Exogenous and Endogenous Effect		
3.7.	Communication			
	3.7.1.	Thesis		
	3.7.2.	Factors of Communication		
	3.7.3.	Elements of Communication		
	3.7.4.	Assertiveness		
3.8. W	orkload N	Management; Human Performance		
	3.8.1.	Background and Consequences		
	3.8.2.	Stress of General Adaptation Syndrome		
	3.8.3.	Causes, Stages and Effects		
	3.8.4.	Prevention		
3.9.	Teamwo	ork		
	3.9.1.	Description of Teamwork		
	3.9.2.	Characteristics of Teamwork		
	3.9.3.	Leadership		
3.10.	Health A	Aspects that Could Affect RPAS Pilots		
	3.10.1.	Disorientation		
	3.10.2.	Illusions		
	3.10.3.	Illnesses		

tech 26 | Structure and Content

Module 4. Operational Procedures

- 4.1. Operational Procedures of Flight
 - 4.1.1. Operative Definition
 - 4.1.2. Acceptable Means
 - 4.1.3. Operational Procedure of the Flight
- 4.2. Operations Manual
 - 4.2.1. Definition
 - 4.2.2. Contents
 - 4.2.3. Index
- 4.3. Operational Scenarios
 - 4.3.1. Justification
 - 4.3.2. Standard Scenarios
 - 4.3.2.1. Night Flights: STSN01
 - 4.3.2.2. Flights in Controlled Airspace: STSE01
 - 4.3.2.3. Urban Scenarios
 - 4.3.2.3.1. Flights in Built-Up Areas: STSA01
 - 4.3.2.3.2. Flights in Built-Up Areas and a Controlled Airspace: STSA02
 - 4.3.2.3.3. Flights in Built-Up Areas and an Atypical Airspace: STSA03
 - 4.3.2.3.4. Flights in Built-Up Areas, a Controlled Airspace and Night Flights: STSA04
 - 4.3.3. Experimental Scenarios
 - 4.3.3.1. Experimental Flights in BVLOS in Segregated Airspace for Aircraft Weighing Less Than 25 kg: STSX01
 - 4.3.3.2. Experimental Flights in BVLOS in Segregated Airspace for Aircraft Weighing More Than 25kg: STSX02
- 4.4. Limitations Related to Operational Space
 - 4.4.1. Maximum and Minimum Altitudes
 - 4.4.2. Limitations of Maximum Distance of Operation
 - 4.4.3. Meteorological Conditions
- 4.5. Operation Limitations
 - 4.5.1. Relative to the Pilot
 - 4.5.2. Relative to the Area of Protection and the Recovery Zone
 - 4.5.3. Relative to the Objects and Dangerous Substances
 - 4.5.4. Related to Flying Facilities

- 4.6. Flight Personnel
 - 4.6.1. The Pilot in Charge
 - 4.6.2. The Observer
 - 4.6.3. The Operator
- 4.7. Operation Supervision
 - 4.7.1. The Operation Manual
 - 4.7.2. Objectives
 - 4.7.3. Responsibility
- 4.8. Prevention of Accidents
 - 4.8.1. The Operation Manual
 - 4.8.2. General Safety Check List
 - 4.8.3. Specific Safety Check List
- 1.9. Other Mandatory Compliance Procedures
 - 4.9.1. Flight Time Records
 - 4.9.2. Maintaining Remote Pilot Aptitude
 - 4.9.3. Maintenance Records
 - 4.9.4. Procedure to Obtain the Airworthiness Certificate
 - 4.9.5. Procedure to Obtain Special Certification for Experimental Flights
- 4.10. Procedure to Become an Operator
 - 4.10.1. Qualification Procedure: Prior Notice
 - 4.10.2. Procedure to Become an Operator: Specialized Air Operations or Experimental Flights
 - 4.10.3. Operator Deregistration and Prior Notification

Module 5. Communication

- 5.1. Radiophonist Qualification for Remote Pilots
 - 5.1.1. Theoretical Requirements
 - 5.1.2. Practical Requirements
 - 5.1.3. Programming
- i.2. Emitters, Receptors and Antennae
 - 5.2.1. Emitters
 - 5.2.2. Receptors
 - 5.2.3. Antennae



Structure and Content | 27 tech

5.3.	General	Principle	s of Rac	lio Tran	smission
0.0.	Ochlerai	1 IIIICIPIC	3 01 1140	no man	3111133101

- 5.3.1. Radio Transmission
- 5.3.2. Causality of Radio Communication
- 5.3.3. Radio Frequency Justification

5.4. Use of Radio

- 5.4.1. Guide to Radiophony at Uncontrolled Aerodromes
- 5.4.2. Practical Communication Guide
- 5.4.3. The O Code
 - 5.4.3.1.Aeronautical
 - 5.4.3.2. Maritime
- 5.4.4. International Alphabet for Radio Communication

5.5. Aeronautical Vocabulary

- 5.5.1. Aeronautical Phrasing Applicable to Drones
- 5.5.2. English-Spanish
- 5.5.3. Spanish-English

5.6. Use of Radio Spectrum Frequencies

- 5.6.1. Definition of the Radio Spectrum
- 5.6.2. Services
- 5.7. Aeronautical Mobile Service
 - 5.7.1. Limitations
 - 5.7.2. Messages
 - 5.7.3. Cancellations

5.8. Radio and Telephone Procedures

- 5.8.1. Language
- 5.8.2. Transmission, Verification and Pronunciation of Numbers
- 5.8.3. Message Transmission Technique

5.9. Communications with Air Traffic Control

- 5.9.1. Communications and Listening
- 5.9.2. Communications Failure in Airfield Traffic
- 5.9.3. Communications Failure in VMC or at Night

5.10. Air Transit Services

- 5.10.1. Classification of Airspace
- 5.10.2. Aeronautical Information Documents: NOTAM, AIP
- 5.10.4. Controlled, Uncontrolled and Segregated Airspace
- 5.10.5. ATC Instructions

tech 28 | Structure and Content

Module 6. Dangerous Goods and Aviation

6.1. Application

- 6.1.1. General Philosophy
 - 6.1.1.1. Definition
 - 6.1.1.2. Historical Review
 - 6.1.1.3. General Philosophy
 - 6.1.1.4. Air Security in the Transport of Dangerous Goods
 - 6.1.1.5. Training
- 6.1.2. Regulation
 - 6.1.2.1. Basis of Regulation
 - 6.1.2.2. Aim of Regulation on Dangerous Goods
 - 6.1.2.3. Structure of DGR
 - 6.1.2.4. Application of the Regulation
 - 6.1.2.5. Relationship with ICAO
 - 6.1.2.6. Applicable Regulations in the Air Transport of Dangerous Goods
 - 6.1.2.7. IATA Regulations on Dangerous Goods
- 6.1.3. Application for Unmanned Aviation: Drones

6.2. Limitations

- 6.2.1. Limitations
 - 6.2.1.1. Prohibited Goods
 - 6.2.1.2. Goods Allowed Under Waiver
 - 6.2.1.3. Goods Allowed as Air Cargo
 - 6.2.1.4. Acceptable Goods
 - 6.2.1.5. Exempt Goods
 - 6.2.1.6. Plane Equipment
 - 6.2.1.7. On-Board Consumption Goods
 - 6.2.1.8. Goods in Excepted Quantities
 - 6.2.1.9. Goods in Limited Quantities
 - 6.2.1.10. Provisions for Dangerous Goods Carried by Passengers or Crew
- 6.2.2. Variations Among States
- 6.2.3. Variations Among Operators

6.3. Classification

- 6.3.1. Classification
 - 6.3.1.1. Class 1 Explosives
 - 6.3.1.2. Class 2 Gases
 - 6.3.1.3. Class 3 Inflammable Liquids
 - 6.3.1.4. Class 4 Inflammable Solids
 - 6.3.1.5. Class 5 Oxidizing Substances and Organic Peroxides
 - 6.3.1.6. Class 6 Toxic and Infectious Substances
 - 6.3.1.7. Class 7 Radioactive Material
 - 6.3.1.8. Class 8 Corrosives
 - 6.3.1.9. Class 9 Miscellaneous or Assorted Goods
- 6.3.2. Exceptions: Permitted Goods
- 6.3.3. Exceptions: Prohibited Goods
- 6.4. Identification
 - 6.4.1. Identification
 - 6.4.2. Dangerous Goods List
 - 6.4.3. Name of Item Shipped
 - 6.4.4. Generic Name (NPE)
 - 6.4.5 Mixtures and Solutions
 - 6.4.6. Special Provisions
 - 6.4.7. Quantity Limitations
- 6.5. Packaging
 - 6.5.1. Packaging Instructions
 - 6.5.1.1. Introduction
 - 6.5.1.2. General Conditions for All Classes Except Class 7
 - 6.5.1.3. Compatibility Requirements
 - 6.5.2. Packaging Groups
 - 6.5.3. Packaging Brands

Structure and Content | 29 tech

6.6.	Packag	ging Specifications	
	6.6.1.	Packaging Specifications	
		6.6.1.1. Features	
		6.6.1.2. Interior Packaging Features	
	6.6.2.	Packaging Tests	
		6.6.2.1. Suitability Testing	
		6.6.2.2. Preparation of Packaging for the Tests	
		6.6.2.3. Area of Impact	
		6.6.2.4. Stacking Test	
	6.6.3.	Test Reports	
6.7.	Branded and Labelled		
	6.7.1.	Branding	
		6.7.1.1. Specifications and Requirements of Branding	
		6.7.1.2. Packaging Brands Specification	
	6.7.2.	Labelling	
		6.7.2.1. The Need to Use Labels	
		6.7.2.2. Attaching the Labels	
		6.7.2.3. Labelling on Packaging	
		6.7.2.4. Labelling of Class or Division	
	6.7.3.	Labelling Specifications	
6.8.	Documentation		
	6.8.1.	Shipper's Declaration	
		6.8.1.1. Cargo Acceptance Procedure	
		6.8.1.2. Acceptance of Dangerous Goods by the Operato	
		6.8.1.3. Verification and Acceptance	
		6.8.1.4. Acceptance of Containers and Cargo Units	
		6.8.1.5. Shipper's Declaration	
		6.8.1.6. Air Waybill	
		6.8.1.7. Conservation of Documents	

	6.8.2.	NOTOC	
		6.8.2.1. NOTOC	
	6.8.3.	Event, Accidents and Incidents Report	
9.	Management		
	6.9.1.	Management	
		6.9.1.1. Storage	
		6.9.1.2. Incompatibilities	
	6.9.2.	Stowage	
		6.9.2.1. Handling Packages Containing Liquid Dangerous Good	
		6.9.2.2. Loading and Securing of Dangerous Goods	
		6.9.2.3. General Load Conditions	
		6.9.2.4. Magnetized Material Load	
		6.9.2.5. Dry Ice Load	
		6.9.2.6. Stowage of Living Animals	
	6.9.3.	Handling Radioactive Goods	
10.	Radioactive Material		
	6.10.1.	Definition	
	6.10.2.	Legislation	
	6.10.3.	Classification	
	6.10.4.	Determination of the Level of Activity	

6.10.5. Determination of Other Features of the Material

tech 30 | Structure and Content

7.3.7.3. Others

7.3.8. Safety Devices

Module 7. Engineering Technology in Flight 7.1. Particularities 7.1.1. Aircraft Description 7.1.2. Motor, Propeller, Rotor(s) 7.1.3. Three-View Plan 7.1.4. Systems That Form Part of the RPAS (Ground Control Station, Catapults, Nets, Additional Information Displays, etc.) Limitations 7.2.1. Mass 7.2.1.1. Maximum Mass 7.2.2. Speeds 7.2.2.1. Maximum Speed 7.2.2.2. Loss of Speed 7.2.3. Limitations of Altitude and Distance 7.2.4. Maneuvering Load Factor 7.2.5. Mass and Centering Limits Authorized Maneuvers 7.2.7. Drive Unit, Propellers, Rotor, If Applicable 7.2.8. Maximum Potential 7.2.9. Engine, Propeller, Rotor Speed 7.2.10. Environmental Limitations of Use (Temperature, Altitude, Wind, Electromagnetic Environment) Abnormal and Emergency Procedures 7.3.1. Engine Failure 7.3.2. Restarting an Engine in Flight 7.3.3. Fire 7.3.4. Gliding 7.3.5. Self-Rotation 7.3.6. Emergency Landing 7.3.7. Other Emergencies 7.3.7.1. Loss of a Means of Navigation 7.3.7.2. Loss of Connection With Flight Control

7.4.	Normal Procedures			
	7.4.1.	Pre-Flight Revision		
	7.4.2.	Commissioning		
	7.4.3.	Take-Off		
	7.4.4.	Cruise Control		
	7.4.5.	Hovering		
	7.4.6.	Landing		
	7.4.7.	Engine Shutdown after Landing		
	7.4.8.	Pre-Flight Revision		
7.5.	Loans			
	7.5.1.	Take-Off		
	7.5.2.	Maximum Crosswind at Take-off		
	7.5.3.	Landing		
	7.5.4.	Maximum Crosswind When Landing		
7.6.	Weight and Centering, Equipment			
	7.6.1.	Reference Unladen Mass		
	7.6.2.	Vacuum Reference Centering		
	7.6.3.	Configuration for the Determination of Mass in Vacuum		
	7.6.4.	List of Equipment		
7.7.	Assembly and Adjustment			
	7.7.1.	Instructions for Assembly and Adjustment		
	7.7.2.	List of User-Accessible Settings and Consequences on Flight Characteristics		
	7.7.3.	Impact of the Installation of Any Special Equipment Related to a Particular Use		
7.8.	Software			
	7.8.1.	Identification of Versions		
	7.8.2.	Verification of its Correct Functioning		
	7.8.3.	Updates		
	7.8.4.	Programming		
	7.8.5.	Aircraft Adjustments		

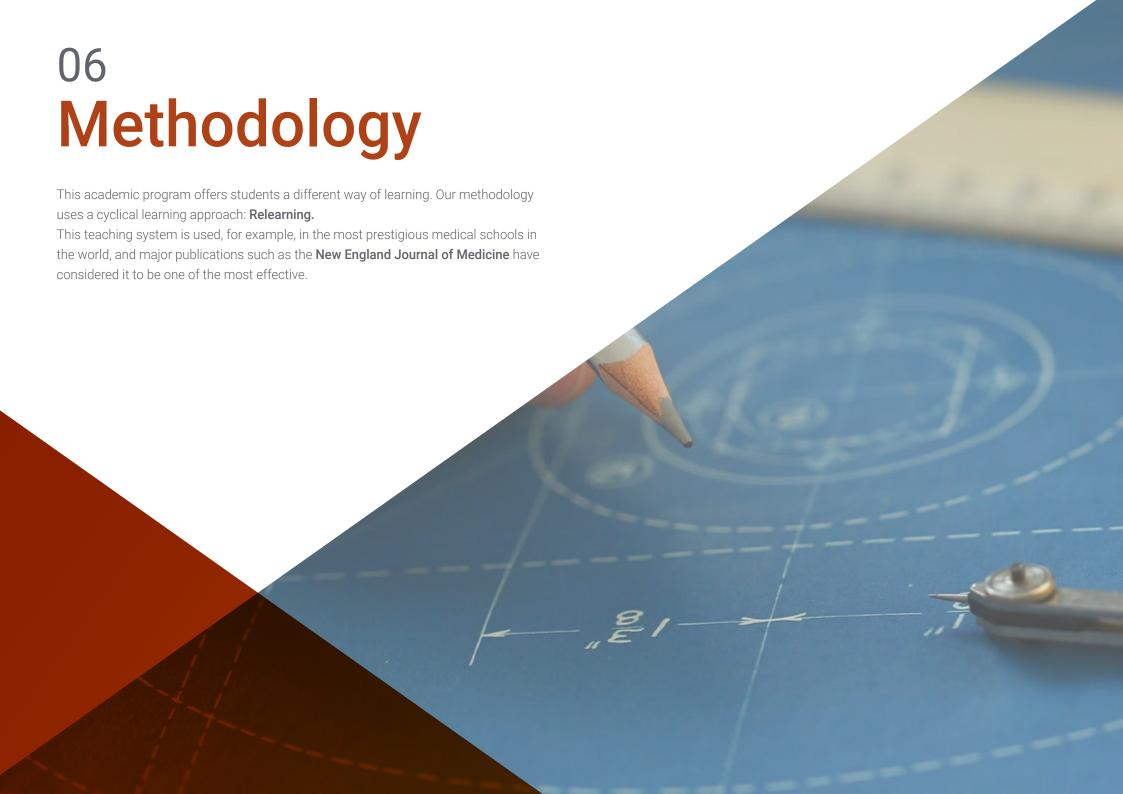
Structure and Content | 31 tech

- 7.9. Safety Study for Declarative Operations
 - 7.9.1. Records
 - 7.9.2. Methodology
 - 7.9.3. Operations Description
 - 7.9.4. Risk Evaluation
 - 7.9.5. Conclusions
- 7.10. Application: Theory to Practice
 - 7.10.1. Flight Syllabus
 - 7.10.2. Expert Testing
 - 7.10.3. Maneuvers

Module 8. Integration of Drones for Industry and Practical Uses

- 8.1. Advanced Air Photography and Video
 - 8.1.1. The Triangle of Exposition
 - 8.1.2. Histograms
 - 8.1.3. Use of Filters
 - 8.1.4. Camera Settings
 - 8.1.5. Delivered to Clients
- 8.2. Advanced Applications of Photography
 - 8.2.1. Panoramic Photography
 - 8.2.2. Low-Light and Night Shots
 - 8.2.3. Interior Videos
- 8.3. Drones in the Construction Industry
 - 8.3.1. Expectations of the Industry and Budgets
 - 8.3.2. Solutions
 - 8.3.3. Automated Image Taking
- 8.4. Risk Assessment with Drones
 - 8.4.1. Air Inspection
 - 8.4.2. Digital Modes
 - 8.4.3. Safety Procedures

- 8.5. Inspection Work with Drones
 - 8.5.1. Inspection of Roofs and Covers
 - 8.5.2. The Right Drone
 - 8.5.3. Inspection of Paths, Roads, Highways and Bridges
- 3.6. Surveillance and Security with Drones
 - 8.6.1. Principles for Implementing a Program with Drones
 - 8.6.2. Factors to Consider When Buying a Drone for Security
 - 8.6.3. Applications and Real Uses
- 8.7. Search and Rescue
 - 8.7.1. Planning
 - 3.7.2. Data Science
 - 8.7.3. Basic Knowledge of the Pilots and Operators for Search and Rescue Missions
- 8.8. Drones in Precision Agriculture I
 - 8.8.1. Particularities of Precision Agriculture
 - 8.8.2. Normalized Difference Vegetation Index
 - 8.8.2.1. Visible Atmospheric Resistance Index (VARI)
- 8.9. Drones in Precision Agriculture II
 - 8.9.1. Drones and Applications
 - 8.9.2. Drones for Monitoring in Precision Agriculture
 - 8.9.3. Techniques Applied in Precision Agriculture
- 8.10. Drones in Precision Agriculture III
 - 8.10.1. Image Acquisition Process for Precision Agriculture
 - 8.10.2. Process of Photogrammetry and Application of the Visible Atmospheric Resistance Index
 - 8.10.3. Interpretation of the Vegetation Indices





tech 34 | Methodology

Case Study to contextualize all content

Our program offers a revolutionary approach to developing skills and knowledge. Our goal is to strengthen skills in a changing, competitive, and highly demanding environment.



At TECH, you will experience a learning methodology that is shaking the foundations of traditional universities around the world"



You will have access to a learning system based on repetition, with natural and progressive teaching throughout the entire syllabus.



The student will learn to solve complex situations in real business environments through collaborative activities and real cases.

A learning method that is different and innovative

This TECH program is an intensive educational program, created from scratch, which presents the most demanding challenges and decisions in this field, both nationally and internationally. This methodology promotes personal and professional growth, representing a significant step towards success. The case method, a technique that lays the foundation for this content, ensures that the most current economic, social and professional reality is taken into account.



Our program prepares you to face new challenges in uncertain environments and achieve success in your career"

The case method is the most widely used learning system in the best faculties in the world. The case method was developed in 1912 so that law students would not only learn the law based on theoretical content. It consisted of presenting students with real-life, complex situations for them to make informed decisions and value judgments on how to resolve them. In 1924, Harvard adopted it as a standard teaching method.

What should a professional do in a given situation? This is the question that you are presented with in the case method, an action-oriented learning method. Throughout the program, the studies will be presented with multiple real cases. They will have to combine all their knowledge and research, and argue and defend their ideas and decisions.

tech 36 | Methodology

Relearning Methodology

TECH effectively combines the Case Study methodology with a 100% online learning system based on repetition, which combines 8 different teaching elements in each lesson.

We enhance the Case Study with the best 100% online teaching method: Relearning.

In 2019, we obtained the best learning results of all online universities in the world.

At TECH, you will learn using a cutting-edge methodology designed to train the executives of the future. This method, at the forefront of international teaching, is called Relearning.

Our university is the only one in the world authorized to employ this successful method. In 2019, we managed to improve our students' overall satisfaction levels (teaching quality, quality of materials, course structure, objectives...) based on the best online university indicators.



Methodology | 37 tech

In our program, learning is not a linear process, but rather a spiral (learn, unlearn, forget, and relearn). Therefore, we combine each of these elements concentrically. This methodology has trained more than 650,000 university graduates with unprecedented success in fields as diverse as biochemistry, genetics, surgery, international law, management skills, sports science, philosophy, law, engineering, journalism, history, and financial markets and instruments. All this in a highly demanding environment, where the students have a strong socio-economic profile and an average age of 43.5 years.

Relearning will allow you to learn with less effort and better performance, involving you more in your training, developing a critical mindset, defending arguments, and contrasting opinions: a direct equation for success.

From the latest scientific evidence in the field of neuroscience, not only do we know how to organize information, ideas, images and memories, but we know that the place and context where we have learned something is fundamental for us to be able to remember it and store it in the hippocampus, to retain it in our long-term memory.

In this way, and in what is called neurocognitive context-dependent elearning, the different elements in our program are connected to the context where the individual carries out their professional activity.

This program offers the best educational material, prepared with professionals in mind:



Study Material

All teaching material is produced by the specialists who teach the course, specifically for the course, so that the teaching content is highly specific and precise.

These contents are then applied to the audiovisual format, to create the TECH online working method. All this, with the latest techniques that offer high quality pieces in each and every one of the materials that are made available to the student.



Classes

There is scientific evidence suggesting that observing third-party experts can be useful.

Learning from an Expert strengthens knowledge and memory, and generates confidence in future difficult decisions.



Practising Skills and Abilities

They will carry out activities to develop specific skills and abilities in each subject area. Exercises and activities to acquire and develop the skills and abilities that a specialist needs to develop in the context of the globalization that we are experiencing.



Additional Reading

Recent articles, consensus documents and international guidelines, among others. In TECH's virtual library, students will have access to everything they need to complete their course.





Students will complete a selection of the best case studies chosen specifically for this program. Cases that are presented, analyzed, and supervised by the best specialists in the world.



Interactive Summaries

The TECH team presents the contents attractively and dynamically in multimedia lessons that include audio, videos, images, diagrams, and concept maps in order to reinforce knowledge.

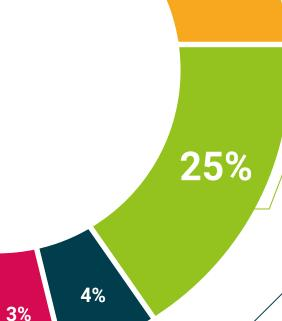


This exclusive educational system for presenting multimedia content was awarded by Microsoft as a "European Success Story".

Testing & Retesting

We periodically evaluate and re-evaluate students' knowledge throughout the program, through assessment and self-assessment activities and exercises, so that they can see how they are achieving their goals.





20%





tech 24 | Certificate

This **Professional Master's Degree in Drone Piloting** contains the most complete and up-to-date program on the market.


After the student has passed the assessments, they will receive their corresponding **Professional Master's Degree** issued by **TECH Technological University** via tracked delivery*.

The certificate issued by **TECH Technological University** will reflect the qualification obtained in the Professional Master's Degree, and meets the requirements commonly demanded by labor exchanges, competitive examinations, and professional career evaluation committees.

Title: Professional Master's Degree in Drone Piloting

Official No of hours: 1,500 h.





^{*}Apostille Convention. In the event that the student wishes to have their paper certificate issued with an apostille, TECH EDUCATION will make the necessary arrangements to obtain it, at an additional cost.

technological university

Professional Master's Degree Drone Piloting

- » Modality: online
- » Duration: 12 months
- » Certificate: TECH Technological University
- » Dedication: 16h/week
- » Schedule: at your own pace
- » Exams: online

